KECK GEOLOGY CONSORTIUM

PROCEEDINGS OF THE TWENTY-FIFTH ANNUAL KECK RESEARCH SYMPOSIUM IN GEOLOGY

April 2012 Amherst College, Amherst, MA

Dr. Robert J. Varga, Editor Director, Keck Geology Consortium Pomona College

> Dr. Tekla Harms Symposium Convenor Amherst College

Carol Morgan Keck Geology Consortium Administrative Assistant

Diane Kadyk Symposium Proceedings Layout & Design Department of Earth & Environment Franklin & Marshall College

Keck Geology Consortium Geology Department, Pomona College 185 E. 6th St., Claremont, CA 91711 (909) 607-0651, keckgeology@pomona.edu, keckgeology.org

ISSN# 1528-7491

The Consortium Colleges

The National Science Foundation

ExxonMobil Corporation

KECK GEOLOGY CONSORTIUM PROCEEDINGS OF THE TWENTY-FIFTH ANNUAL KECK RESEARCH SYMPOSIUM IN GEOLOGY ISSN# 1528-7491

April 2012

Robert J. Varga Editor and Keck Director Pomona College Keck Geology Consortium Pomona College 185 E 6th St., Claremont, CA 91711 Diane Kadyk Proceedings Layout & Design Franklin & Marshall College

Keck Geology Consortium Member Institutions:

Amherst College, Beloit College, Carleton College, Colgate University, The College of Wooster, The Colorado College, Franklin & Marshall College, Macalester College, Mt Holyoke College, Oberlin College, Pomona College, Smith College, Trinity University, Union College, Washington & Lee University, Wesleyan University, Whitman College, Williams College

2011-2012 PROJECTS

TECTONIC EVOLUTION OF THE CHUGACH-PRINCE WILLIAM TERRANE, SOUTH-CENTRAL ALASKA

Faculty: JOHN GARVER, Union College, Cameron Davidson, Carleton College Students: EMILY JOHNSON, Whitman College, BENJAMIN CARLSON, Union College, LUCY MINER, Macalester College, STEVEN ESPINOSA, University of Texas-El Paso, HANNAH HILBERT-WOLF, Carleton College, SARAH OLIVAS, University of Texas-El Paso.

ORIGINS OF SINUOUS AND BRAIDED CHANNELS ON ASCRAEUS MONS, MARS

Faculty: ANDREW DE WET, Franklin & Marshall College, JAKE BLEACHER, NASA-GSFC, BRENT GARRY, Smithsonian

Students: JULIA SIGNORELLA, Franklin & Marshall College, ANDREW COLLINS, The College of Wooster, ZACHARY SCHIERL, Whitman College.

TROPICAL HOLOCENE CLIMATIC INSIGHTS FROM RECORDS OF VARIABILITY IN ANDEAN PALEOGLACIERS

Faculty: DONALD RODBELL, Union College, NATHAN STANSELL, Byrd Polar Research Center Students: CHRISTOPHER SEDLAK, Ohio State University, SASHA ROTHENBERG, Union College, EMMA CORONADO, St. Lawrence University, JESSICA TREANTON, Colorado College.

EOCENE TECTONIC EVOLUTION OF THE TETON-ABSAROKA RANGES, WYOMING

Faculty: JOHN CRADDOCK. Macalester College, DAVE MALONE. Illinois State University Students: ANDREW KELLY, Amherst College, KATHRYN SCHROEDER, Illinois State University, MAREN MATHISEN, Augustana College, ALISON MACNAMEE, Colgate University, STUART KENDERES, Western Kentucky University, BEN KRASUSHAAR

INTERDISCIPLINARY STUDIES IN THE CRITICAL ZONE, BOULDER CREEK CATCHMENT, FRONT RANGE, COLORADO

Faculty: DAVID DETHIER, Williams College Students: JAMES WINKLER, University of Connecticut, SARAH BEGANSKAS, Amherst College, ALEXANDRA HORNE, Mt. Holyoke College

DEPTH-RELATED PATTERNS OF BIOEROSION: ST. JOHN, U.S. VIRGIN ISLANDS

Faculty: *DENNY HUBBARD* and *KARLA PARSONS-HUBBARD*, Oberlin College Students: *ELIZABETH WHITCHER*, Oberlin College, *JOHNATHAN ROGERS*, University of Wisconsin-Oshkosh, *WILLIAM BENSON*, Washington & Lee University, *CONOR NEAL*, Franklin & Marshall College, *CORNELIA CLARK*, Pomona College, *CLAIRE MCELROY*, Otterbein College.

THE HRAFNFJORDUR CENTRAL VOLCANO, NORTHWESTERN ICELAND

Faculty: *BRENNAN JORDAN*, University of South Dakota, *MEAGEN POLLOCK*, The College of Wooster Students: *KATHRYN KUMAMOTO*, Williams College, *EMILY CARBONE*, Smith College, *ERICA WINELAND-THOMSON*, Colorado College, *THAD STODDARD*, University of South Dakota, *NINA WHITNEY*, Carleton College, *KATHARINE*, *SCHLEICH*, The College of Wooster.

SEDIMENT DYNAMICS OF THE LOWER CONNECTICUT RIVER

Faculty: SUZANNE O'CONNELL and PETER PATTON, Wesleyan University Students: MICHAEL CUTTLER, Boston College, ELIZABETH GEORGE, Washington & Lee University, JONATHON SCHNEYER, University of Massaschusetts-Amherst, TIRZAH ABBOTT, Beloit College, DANIELLE MARTIN, Wesleyan University, HANNAH BLATCHFORD, Beloit College.

ANATOMY OF A MID-CRUSTAL SUTURE: PETROLOGY OF THE CENTRAL METASEDIMENTARY BELT BOUNDARY THRUST ZONE, GRENVILLE PROVINCE, ONTARIO

Faculty: WILLIAM PECK, Colgate University, STEVE DUNN, Mount Holyoke College, MICHELLE MARKLEY, Mount Holyoke College

Students: *KENJO AGUSTSSON*, California Polytechnic State University, *BO MONTANYE*, Colgate University, *NAOMI BARSHI*, Smith College, *CALLIE SENDEK*, Pomona College, *CALVIN MAKO*, University of Maine, Orono, *ABIGAIL MONREAL*, University of Texas-El Paso, *EDWARD MARSHALL*, Earlham College, *NEVA FOWLER-GERACE*, Oberlin College, *JACQUELYNE NESBIT*, Princeton University.

Funding Provided by: Keck Geology Consortium Member Institutions The National Science Foundation Grant NSF-REU 1005122 ExxonMobil Corporation

Keck Geology Consortium: Projects 2011-2012 Short Contributions—South-Central Alaska Project

TECTONIC EVOLUTION OF THE CHUGACH-PRINCE WILLIAM TERRANE IN PRINCE WILLIAM SOUND AND KODIAK ISLAND, ALASKA

Project Faculty: JOHN GARVER, Union College, CAMERON DAVIDSON, Carleton College

ANALYSIS OF DETRITAL ZIRCON FISSION TRACK AGES OF THE UPPER CRETACEOUS VALDEZ GROUP AND PALEOGENE ORCA GROUP IN WESTERN PRINCE WILLIAM SOUND, ALASKA

BENJAMIN M. CARLSON. Union College Research Advisor: John I. Garver

PALEOMAGNETISM OF THE KNIGHT ISLAND OPHIOLITE, PRINCE WILLIAM SOUND, ALASKA

STEVEN ESPINOSA, University of Texas at El Paso Research Advisor: Terry Pavlis

U-Pb DETRITAL ZIRCON PROVENANCE OF THE PALEOGENE ORCA GROUP, CHUGACH-PRINCE WILLIAM TERRANE, ALASKA

HANNAH LOUISE HILBERT-WOLF, Carleton College Research Advisors: Cameron Davidson & John Garver

ORIGIN OF THE LATE EOCENE ESHAMY SUITE GRANITOIDS IN WESTERN PRINCE WILLIAM SOUND, ALASKA

EMILY JOHNSON, Whitman College Research Advisor: Kirsten Nicolaysen

GEOCHEMISTRY OF THE KNIGHT ISLAND OPHIOLITE AND CHENEGA ISLAND VOLCANICS, PRINCE WILLIAM SOUND, ALASKA

LUCY MINER, Macalester College Research Advisor: Karl R. Wirth

U/PB DETRITAL ZIRCON STUDY OF THE UPPER CRETACEOUS TO MIOCENE STRATA OF KODIAK ISLAND, ALASKA

SARAH J. OLIVAS, University of Texas at El Paso Research Advisor: Diane I. Doser

> Keck Geology Consortium Pomona College 185 E. 6th St., Claremont, CA 91711 Keckgeology.org

GEOCHEMISTRY OF THE KNIGHT ISLAND OPHIOLITE AND CHENEGA ISLAND VOLCANICS, PRINCE WILLIAM SOUND, ALASKA

LUCY MINER, Macalester College Research Advisor: Karl R. Wirth

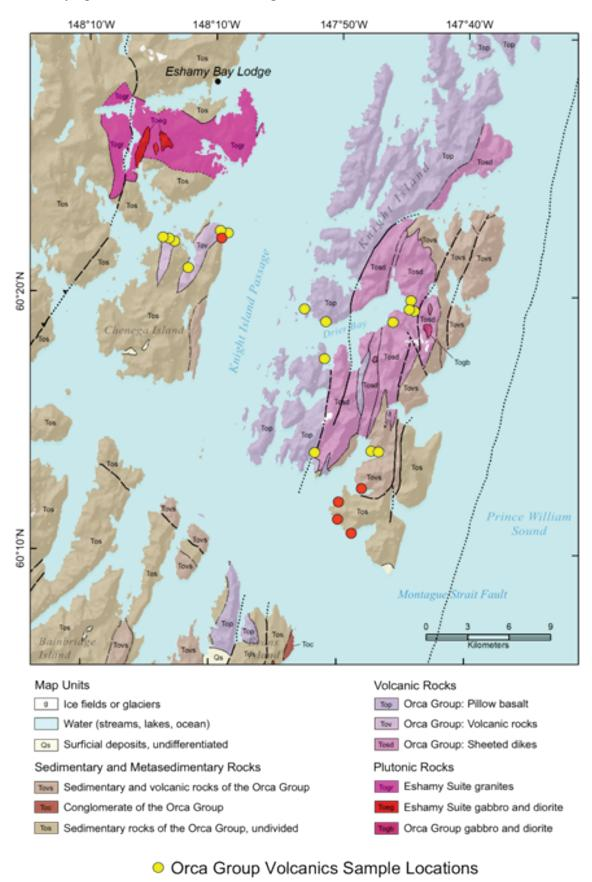
INTRODUCTION

The tectonic evolution of southern Alaska is defined by a long history of subduction, accretion, and coastwise transport of terranes along the North American margin (e.g. Plafker et al., 1994). Cowen (1982, 2003) and Haeussler et al. (2003) propose two competing hypotheses for the formation and transport history of the Mesozoic-Tertiary Chugach-Prince William terrane that extends for at least 2000 kilometers along the margin from Sanak Island in the west to Baranof Island in the East (Fig. 1 in Garver and Davidson, this volume). Paleomagnetic and geologic data suggest that the Chugach-Prince William terrane has experienced major coast-parallel northward transport along strike slip faults and thus there are critical questions about the timing and location of terrane accretion (Cowan, 2003; Haeussler et al., 2003; Sisson et al., 2003; Plafker et al., 1994). Near-trench intrusions of the Chugach-Prince William terrane by the Paleogene Sanak-Baranof magmatic belt are strong evidence for ridge subduction and these plutons show a distinct west-east age progression from 61 Ma on Sanak Island to 50 Ma on Baranof Island (Bradley et al., 2003; Haeussler et al., 2003). Cowen (1982, 2003) suggests that ridge subduction (Kula-Farallon) took place near the latitude of Washington State but Haeussler et al. (2003) introduced the Resurrection plate to explain a more northerly option for this plutonic belt

The Chugach-Prince William terrane is dominated by trench-fill turbidites but it also includes several imbricated ophiolites, notably the Resurrection Penninsula and Knight Island ophiolites. Close correlation in the ages of the ophiolites with the Sanak-Baranof intrusives suggests that the ophiolites are remnants of the Kula-Farallon ridge subduction (Crowe et al., 1992; Lytwyn et al., 1997; Bradley et al., 2003).

The early Tertiary Cresent terrane in Washington State and Metchosin Igneous Complex on southern Vancouver Island consist of basalts interbedded with clastic sediments, dated at 57-51 Ma (Duncan et al., 1982; Babcock et al., 1994; Timpa, 2005). The tectonic setting for the formation of these early Tertiary rocks has been controversial and are interpreted as seamounts. ophiolites, and rift-basin rocks (Glassley, 1974; Babcock et al., 1992; Timpa, 2005; Hirsch and Babcock, 2009). Another terrane of Upper Cretaceous flysch and early Tertiary submarine basalts called the Yakutat block is assumed to have formed south of its present location in the Northern Gulf of Alaska (Burns, 1983). The flysch appears to be correlative to the Chugach terrane and although the early Tertiary basalts are not well exposed, the occurrence of these rocks suggest that they are correlative to the Crescent Terrane of the Pacific Northwest (Bruns, 1983).

Basaltic rocks from the Upper Cretaceous Valdez Group of the Chugach terrane are interpreted to have formed as a primitive island-arc or mid ocean ridge (MOR) setting (Crowe et al., 1992; Lytwyn et al., 1997). Discriminant diagrams using relatively immobile trace elements define the Resurrection Penninsula and Knight Island volcanics of the Orca Group as mid ocean ridge basalts (MORB) and ocean floor tholeiites (Nelson and Nelson, 1992; Plafker et al., 1994). Trace-element abundances from the basalts of these two ophiolites show little enrichment in incompatible elements and show some calc-alkaline signatures, inferred to be the result of sediment contamination of normal mid ocean ridge basalt (Bradley et al., 2003; Lytwyn et al., 1997; Nelson and Nelson, 1992; Crowe et al., 1992). This chemical variation could indicate that the ophiolites formed at a spreading center proximal to a subduction zone but the question remains, are all the volcanic rocks of the Chugach-Prince William terrane from the same source, and if so, what is



Orca Group Sediment Sample Locations

Figure 1. Geologic map of study area for Orca Group volcanics and sediments in Prince William Sound, Alaska

the geochemical nature of that source?

The goal of this study is to investigate the geochemistry of the volcanic rocks from Knight Island and Chenega Island in Prince William Sound, Alaska to explain their relationship, source, tectonic setting, and thus, history. Geochemical data from the Orca Group volcanics are compared to submarine basalts of the Pacific Northwest in order to test models of significant coastwise terrane transport suggested by (Cowan, 1982, 2003).

GEOLOGIC SETTING

The Orca Group, an accreted Paleocene to Upper Eocene deep-sea-fan complex (see Hilbert-Wolf, this volume) contains ophiolites and other volcanic units and together the sediment and volcanics define the Prince William terrane (Plafker et al., 1994; Winkler, 1976). The Orca Group is complexly folded, faulted, and metamorphosed, ranging primarily from prehnitepumpellyite facies to low greenschist facies, but the outermost rocks on Montague are zeolite facies (Tysdal et al., 1977; Plafker et al., 1994).

Volcanic rocks comprise ~15% of the Orca Group and consist of ophiolite sequences located on Resurrection Peninsula, Knight Island, and Glacier Island (Nelson and Nelson, 1992; Crowe et al., 1992). The Knight Island ophiolite is a fault-bounded complex within isoclinally folded flysch of the Orca Group. Knight Island has not been dated but plagiogranite from the Resurrection Penninsula ophiolite has been dated at 57 Ma and is thus inferred to be the age of the Knight Island ophiolite (Nelson and Nelson, 1992). Oceanic crustal rocks of Knight Island include a sequence of pillow and massive basalt (5,000 m thick) and sheeted dikes, affected by greenschist-facies metamorphism, and limited ultramafic rocks (Tysdal et al., 1977; Nelson and Nelson, 1992; Crowe et al., 1992).

Volcanic rocks of the Orca Group not associated with the Knight Island ophiolite include sections of pillow basalt, massive flows, and flow breccia, with minor flysch (Crowe et al., 1992; Plafker et al., 1994). These volcanics are thought to be broadly compatible with the ophiolites of the Orca Group and this study investigates the two volcanic suites, specifically how they can be modeled by varying degrees of fractional crystallization and sediment mixing and their relation to the Resurrection Penninsula ophiolite and basalts of the Crescent terrane.

ANALYTICAL METHODS

Twenty-nine samples of volcanic rocks from the Orca Group were collected for geochemical analysis. Seven samples were collected from Chenega Island, all basalts, including five pillows and two massive flows (Fig. 1). Twenty-two samples were collected from Knight Island at a number of localities (Fig. 1). Eighteen of the Knight Island volcanic samples were labeled in the field as basalts; five pillows, two flows, and ten dikes. Three gabbros were sampled from Knight Island and one quartz diorite was collected. Additionally, nine samples of Orca Group sediments were collected from five localities (Fig. 1). Sample preparation and whole-rock geochemical analyses took place at Macalester College in Saint Paul, MN. All 29 volcanic samples and nine sediment samples were made into beads and pellets for analysis of major and minor elements, respectively. Geochemical analysis was performed using the Phillips PW2400 Xray Fluorescence Spectrometer at Macalester College.

PETROGRAPHY

In thin section, Knight Island volcanics are mostly intergranular with less-abundant porphyritic textures. Phenocrysts of plagioclase are subhedral to euhedral and typically strongly zoned whereas clinopyroxene phenocrysts are subhedral and crystallized after the plagioclase. The phenocrysts reside in a cloudy matrix of clinopyroxene, chlorite, and opaque minerals. Samples of volcanic rocks from Chenega Island are thoroughly altered at low-grade conditions (greenschist) as evidenced by abundant chlorite and actinolite as interstitial minerals. No fresh glass is visible in these samples.

GEOCHEMICAL RESULTS

Petrographic observations indicate the Orca Group volcanics of Prince William Sound have undergone low-grade metamorphism but retain primary igneous textures. Thermal studies indicate that in this area

the rocks cooled form peak metamorphic conditions at about 38-40 Ma (Carlson, this volume). Certain incompatible trace elements are thus used in the successive plots because they are known to be relatively immobile during hydrothermal alteration and lowgrade metamorphic conditions.

Major element classification of the Orca Group volcanic rocks is made using the Jensen cation plot (1976) (Fig. 2). Almost all samples from this study fall within the basalt fields (Fig. 2); all but two of the volcanics from Chenega Island are tholeiitic high-Fe basalts, whereas the Knight Island volcanic rocks are tholeiitic, or transitional to calc-alkaline, high-Mg basalts (Fig. 2). One sample plots as an andesite, and a sample of a coarse-grained intrusive rock collected in Mummy Bay (south end of Knight Island) is classified as a dacite by this diagram (Jensen, 1976).

Incompatible trace element abundances for the least altered Orca Group volcanic samples (Fig. 3) have normalized values near those of N-MORB values (near 1) for the immobile elements Nb to Yb, but have somewhat enriched values for the more incompatible elements Sr, K, Rb, Ba, and Th. Volcanic rocks from Knight Island and Chenega Island have similar trace element patterns, but the Chenega Island volcanics are more enriched in K, Rb, Ba, and Y, and relatively depleted in Nb. Compared with the volcanic rocks, Orca sediments show a stronger enrichment in the LILE and exhibit a slight enrichment in Nb to Hf, and slight depletion in Sm, Ti, Y, and Yb (Fig. 3).

On the discrimination diagram shown in Figure 4, Knight Island volcanics plot mostly in the fields of volcanic arc basalt and either modern within plate basalt or N-MORB while the Chenega Island volcanics plot only in the Yttrium-rich edge of the N-MORB and volcanic arc basalt field. No overlap is observed between the two volcanic suites on diagrams using these elements (Fig. 4).

DISCUSSION

Geochemical results from this study suggest that volcanic rocks of Knight Island and Chenega Island are distinct volcanic suites. For major elements, Chenega Island volcanics contain more Fe than Knight Island, suggesting lower degrees of fractional melting in the production of the Chenega volcanics (Fig. 2). The variation in Sr, K, Rb, Ba, and Th between the volcanics of Chenega Island and Knight Island suggest derivation from different sources, possibly by partial melting, sediment contamination, or other mantle processes.

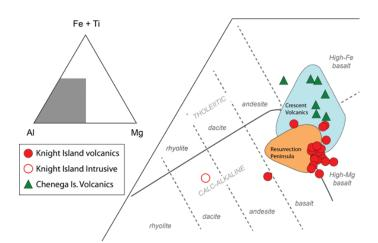
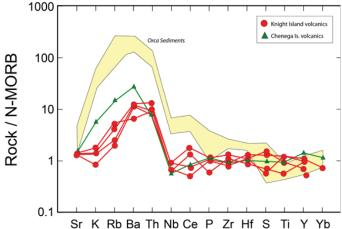


Figure 2. Ternary classification diagram of whole rock geochemical analysis from volcanics of the Orca Group. End members are cation concentrations of Fe+Ti, Al, and Mg. Shaded fields represent volcanics of the Crescent terrane (Glassley, 1974) and Resurrection Peninsula basalts (Lytwyn et al., 1997)



Sr K Rb Ba Th Nb Ce P Zr Hf S Ti Y Yb Figure 3. Spider diagram of trace element abundances of Orca Group volcanics and sediments normalized to N-MORB (Sun and McDonough, 1989). Analyses of Knight Island volcanics (circles) and Chenega Island volcanics (triangles) indicate slight enrichment of LILE relative to N-MORB, suggesting they did not form in a mid ocean ridge setting.

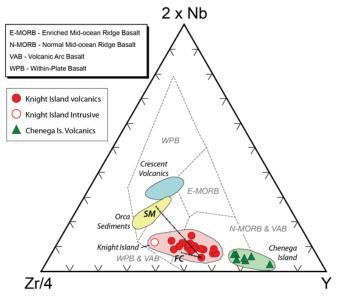


Figure 4. Discriminant diagram using 2*Nb, Zr/4, and Y. Longer dashed line (SM) represents a sediment mixing line at ten percent increments between basalt and sediment. Shorter dashed line (FC) represents fractional crystallization model at ten percent increments from F = 1.0 to F = 0.2

Orca Group volcanics appear to follow a trend consistent fractional crystallization (Figures 4 and 5). While these are clearly geochemically distinct suites, it appears that the volcanics from Chenega and Knight Islands could be derived from the same depleted source, produced by varying degrees of fractional melting (Figs. 4 and 5). Overall, the trace element abundances of both groups are similar to volcanic rocks erupted in supra-subduction zone settings. The low Nb and high LILE values of the Orca Group volcanics indicate their likely derivation from a depleted mantle source that has been modified by supra-subduction zone processes (Fig. 4).

Knight Island volcanics overlap with volcanics of the Resurrection Peninsula, verifying the correlation between these two ophiolite sequences (Fig. 2; Lytwyn et al., 1997; Nelson and Nelson, 1992). Resurrection Peninsula lavas and dikes exhibit relative enrichments in these same incompatible elements, Th, K, Rb, and Ba, further suggesting the correlation between the Orca Group ophiolites (Crowe et al., 1992; Nelson and Nelson, 1992).

Certain tectonic settings are implied by the results

of this study though future research is needed to completely explain the tectonic environment of the Chugach-Prince William terrane. Trace element abundances compared to N-MORB suggest that the Orca Group volcanics formed in an environment markedly enriched in incompatible elements in relation to N-MORB (Fig. 3).

Most Knight Island samples compositionally plot in a range that can be accounted for by fractional crystallization of a MORB parent (Figs. 4 and 5). Previous researchers have proposed that the volcanic rocks of Knight Island, Resurrection Peninsula, and Chenega Island are related by variable partial melting of a MORB type mantle combined with variable interaction with sediment (Lytwyn et al., 1997). Lytwyn et al. (1997) and Nelson and Nelson (1992) proposed that the flysch contaminated basaltic lavas as they migrated upward along a partially subducted ridge before eruption. To test these models, sediment mixing and fractional crystallization models were created to consider how such processes contributed to the production of the varying geochemical compositions of the Chenega Island and Knight Island volcanics (Lytwyn et al., 1997; Barker et al., 1992). End members of the sediment mixing model are the most primitive volcanic sample and an average of the Orca sediments (Figs. 4 and 5). The fractional crystallization model uses Lytwyn's (1997) proportions of crystallizing phases of olivine, clinopyroxene, plagioclase, spinel, and magnetite, providing a fractional crystallization path that fits the trend of the volcanics in this study (Figs. 4 and 5). On Knight Island, Orca flysch is interbedded with pillow lavas (Fig. 3 in Hilbert-Wolf, this volume), signifying that the sediments likely covered the subducting ridge. Thus, the sediment-mixing model in Figures 4 and 5 cannot account for the full range of basaltic compositions in this study.

The geochemical results of this study could lead to correlation between the volcanics of the Prince William and the Crescent terranes. Major element data (Fig. 2) shows that the Crescent terrane basalts overlap with the compositions of Orca Group volcanics, indicative of their potential derivation from the same source. A field representing the Crescent volcanics in Figure 4 denotes a within-plate basalt tectonic setting,

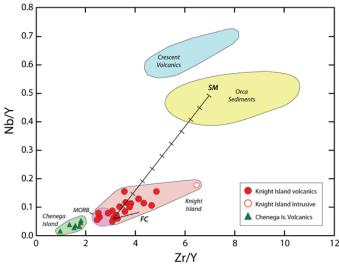


Figure 5. Binary diagram of Nb/Y versus Zr/Y. Knight Island (circles) and Chenega Island (triangles) follow similar fractionation trends. Symbols and modals are same in Figure 4.

consistent with the suggestion of a rift environment proximal to the continental margin (Timpa, 2005; Smith et al., 2009).

CONCLUSION

Early Tertiary subduction of a mid ocean spreading ridge beneath the accretionary complex of the Chugach-Prince William terrane provides a framework for the tectonic history of the area (Lytwyn et al., 1997; Bradley et al., 2003). The compositions of Orca Group volcanics on Knight and Chenega Islands are similar to each other, and to those of the Resurrection Peninsula (Lytwyn et al, 1997; Nelson and Nelson 1992). The range of basalt compositions within the Orca volcanics cannot be sucessfully modeled by mixing Orca Group flysch with parental basaltic melts; a fractional crystallization model better accounts for the trend observed in the Knight Island and Chenega Island volcanics. Basalts from the Crescent terrane of show markedly similar compositions to the Orca Group volcanics when utilizing major elements Fe + Ti, Al, and Mg, supporting Cowan's hypothesis of terrane translation though further investigations are recommended (Cowan, 2003). Further, geochemical analysis should be performed on other Orca Group volcanics that are not part of the ophiolites.

ACKNOWLEDGEMENTS

This project is part of a larger Keck Consortium Project led by Cameron Davidson and John Garver, funded in part by the National Science Foundation. This project, John Garver (NSF EAR 1116554) and Cameron Davidson (EAR 1116536), and NSF EAR 1062720 (Robert Varga and the Keck Consortium). I thank Karl Wirth for his guidance in the field and meticulous support and unwavering commitment to my project in the lab and in the writing process. I credit John Garver and Cameron Davidson for their direction and advice throughout the execution of this project. Sample preparation and XRF Spectrometer analysis were performed at Macalester College and could not have happened wifthout the help from Jeff Thole, Colin Robbins, Emily Johnson, Evan Elderbrock, and Jake Moen. The Minnesota Space Grant Consortium is recognized for their contribution to the lab work of this project.

REFERENCES

- Babcock, R. S.; Suczek, C. A.; Engebretson, D. C., 1994, The Crescent "terrane", Olympic Peninsula and southern Vancouver Island. In Lasmanis, Raymond; Cheney, E. S., convenors, Regional geology of Washington State: Washington Division of Geology and Earth Resources Bulletin 80, p. 141-157
- Barker, F., Farmer, G. L., Ayuso, R. A., Plafker, G., and Lull, J. S., 1992, The 50 Ma Granodiorite of the Eastern Gulf of Alaska: Melting in an Accretionary Prism in the Forearc, Journal of Geophysical Research, 97(B5), 6757-6778, doi: 10.1029/92JB00257
- Bradley, D.C., Kusky, T.M., Haeussler, P.J., Goldfarb, R.J., Miller, M.L., Dumoulin, J.A., Nelson, S.W. & Karl, S.M. 2003, Geologic signature of early Tertiary ridge subduction in Alaska; Geology of a transpressional orogen developed during ridge-trench interaction along the North Pacific margin, Special Paper - Geological Society of America, vol. 371, pp. 19-49.

- Bruns, T. R., 1983, Model for the origin of the Yakutat Block, an accreting terrane in the northern Gulf of Alaska, Geology, 11(12): 718-721.
- Carlson, B.M., 2012 (this volume), Cooling and provenance revealed through detrital zircon fission track dating of the Upper Cretaceous Valdez Group and Paleogene Orca Group in Western Prince William Sound, Alaska; Proceedings from the 25th Keck Geology Consortium Undergraduate Research Symposium, Amherst MA.
- Cowan, D.S., 1982, Geological evidence for post-40 m.y. B.P. large-scale northwestward displacement of part of southeastern Alaska, Geology, v. 10, p. 309-313
- Cowan, D.S., 2003, Revisiting the Baranof-Leech River hypothesis for early Tertiary coastwise transport of the Chugach-Prince William terrane. Earth and Planetary Science Letters, v. 213, 463-475.
- Crowe, D.E., Nelson, S.W., Brown, P.E., Shanks, W.C., III, and Valley, J.W., 1992, Geology and geochemistry of volcanogenic massive sulfide deposits and related igneous rocks, Prince William Sound, southern Alaska: Economic Geology, v. 87, p. 1722-1746.
- Glassley, W., 1974, Geochemistry and tectonics of the Crescent volcanic rocks, Olympic Peninsula, Washington, Geological Society of America Bulletin, 85, 785–794
- Haeussler, P.J., Bradley, D.C., Wells, R.E. & Miller, M.L. 2003, Life and death of the Resurrection Plate; evidence for its existence and subduction in the northeastern Pacific in Paleocene-Eocene time, Geological Society of America Bulletin, vol. 115, no. 7, pp. 867-880
- Hilbert-Wolf, H.L., 2012 (this volume), A U/Pb detrital zircon provenance of the flysch of the Paleogene Orca Group, Chugach-Prince William terrane, Alaska; Proceedings from the 25th Keck Geology Consortium Undergraduate Research Symposium, Amherst MA.

- Hirsch, D. M., and Babcock, R. S., 2009, Spatially heterogeneous burial and high-P/T metamorphism in the Crescent Formation, Olympic Peninsula, Washington, American Mineralogist, vol. 94(8-9), p. 1103-1110
- Jensen, L. S., 1976, A New Cation Plot for Classifying Subalkalic Volcanic Rocks, Ontario Division of Mines, vol. 22
- Lytwyn, J., Casey, J., Gilbert, S., and Kusky, T., 1997, Arc-like mid-ocean ridge basalt formed seaward of a trench-forearc system just prior to ridge subduction: An example from subaccreted ophiolites in southern Alaska: Journal of Geophysical Research, v. 102, no. B5, p. 10225-10243.
- Nelson, S.W., and Nelson, M.S., 1993, Geochemistry of ophiolitic rocks from Knight Island, Prince William Sound, Alaska: U.S. Geological Survey Bulletin 2068, p. 130-142.
- Plafker, G., Moore, J.C. & Winkler, G.R. 1994, Geology of the Southern Alaska margin in The geology of Alaska, eds. G. Plafker & H.C. Berg, Geological Society of America, Boulder, CO, v. G-1, p. 389–449.
- Sisson, V. B., 2003 Introduction: An overview of ridge-trench interactions in modern and ancient settings. In V. B. Sisson, Geology of a transpressional orogen developed during ridge-trench interaction along the North Pacific margin. Boulder: Geological Society of America Special Paper 371.
- Smith, E. A., Waldron, E., and Clark, K., 2009, Chemical and Structural Analysis of the Lower Crescent Formation at Mt. Tebo and Lake Cushman, Olympic Peninsula, Washington: Evidence for Tertiary Rifting. Geological Society of America Abstracts with Programs, Vol. 41, No. 7, p. 116
- Sun, S. S. and McDonough, W. F., 1989, Chemical and isotopic systematics of oceanic basalts; implications for mantle composition and processes

(in Magmatism in the ocean basins), Geological Society Special Publications, vol. 42 p. 313-345

- Timpa, S., Gillis, K.M., and Canil, D. (2005) Accretion-related metamorphism of the Metchosin Igneous Complex, southern Vancouver Island, British Columbia. Canadian Journal of Earth Sciences, 42, 1467–1479.
- Winkler, G. R. 1976, Deep-Sea Fan Deposition of the Lower Tertiary Orca Group, Eastern Prince William Sound, Alaska. Open-File Report 76-83, U.S. Geological Survey, 20 p.